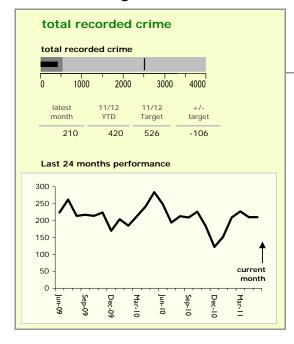
Melton Borough: crime reduction dashboard 2011/12: May 2011






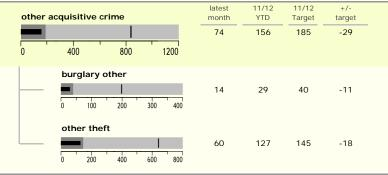
national indicators 0.37 NI15: serious violent crime NI20: assault with less serious injury 2.56 NI16: serious acquisitive crime 6.34

(Rate per 1,000 population)

top 10 high crime areas	recorded offences 11/12 YTD
Melton Craven West	58
Melton Egerton East	28
Melton Warwick East	25
Melton Dorian North	24
Melton Warwick West	23
Melton Sysonby South	18
Gaddesby, Great Dalby & Burton Lazars	18
Melton Egerton South West	18
Melton Dorian South	17
Waltham-on-the-Wolds & Scalford	16



County Council latest 11/12 11/12 +/serious violent crime (NI 15) month YTD Target target 2 3 -1 assault with less serious injury (NI 20*) 10 21 -19 300 -50.5%* assault without injury 19 32 other violence against the person 12 27 25 2 100 300 * LAA reduction target of 3% latest 11/12 11/12 +/serious acquisitive crime (NI16) month YTD Target target 27 52 75 -23 600 800 burglary dwelling 14 30 10 +20 theft from vehicle 13 -34 theft twoc -9 5 robbery 2 +0 11/12



Designed by Jeff Hardy. Produced by the Research and Information Team, Leicestershire County Council

Data Source : Leicestershire Constabulary CIS (provided by the Performance Review Team)

Contact: jefferson.hardy@leics.gov.uk. 0116 305 7342